


OPTION B



NATIVE PLANTS



OPTION A







ADDITIONAL TRAIL BOLLARDS






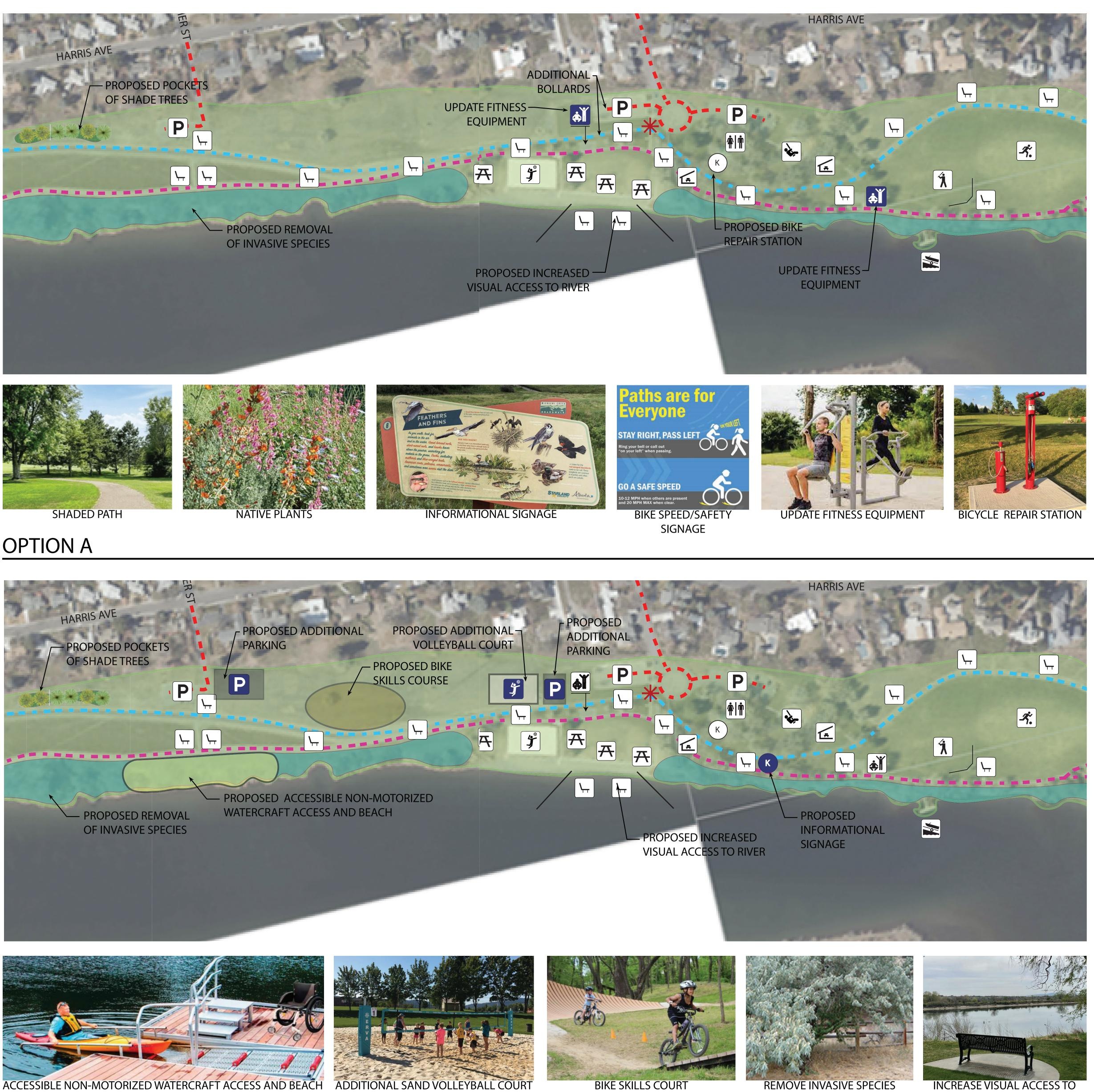
REMOVE INVASIVE SPECIES



VOTE HERE FOR OPTION B - PROPOSED INFORMA-TIONAL SIGNAGE ----PROPOSED INCREASED VISUAL ACCESS TO RIVER P LEGEND INCREASE VISUAL ACCESS TO RIVER IN EXERCISE/FITNESS * **K** INFO KIOSK SELECT LOCATIONS TRAIL ACCESS * BOAT RAMP PARKING LOT PARK ENTRY NATIVE RESTORATION BASKETBALL *** †** RESTROOMS AREA **RIVERFRONT TRAIL :** PICNIC TABLE BASEBALL _ _ _ _ PEDESTRIAN RIVERFRONT TRAIL : MULTI-USE TENNIS PICNIC SHELTER ____ RIVERFRONT TRAIL : PLAYGROUND SOCCER _ _ _ _ _ BICYCLE VEHICULAR ACCESS _ _ _ _ SCALE : NOT TO SCALE

VOTE HERE FOR OPTION A

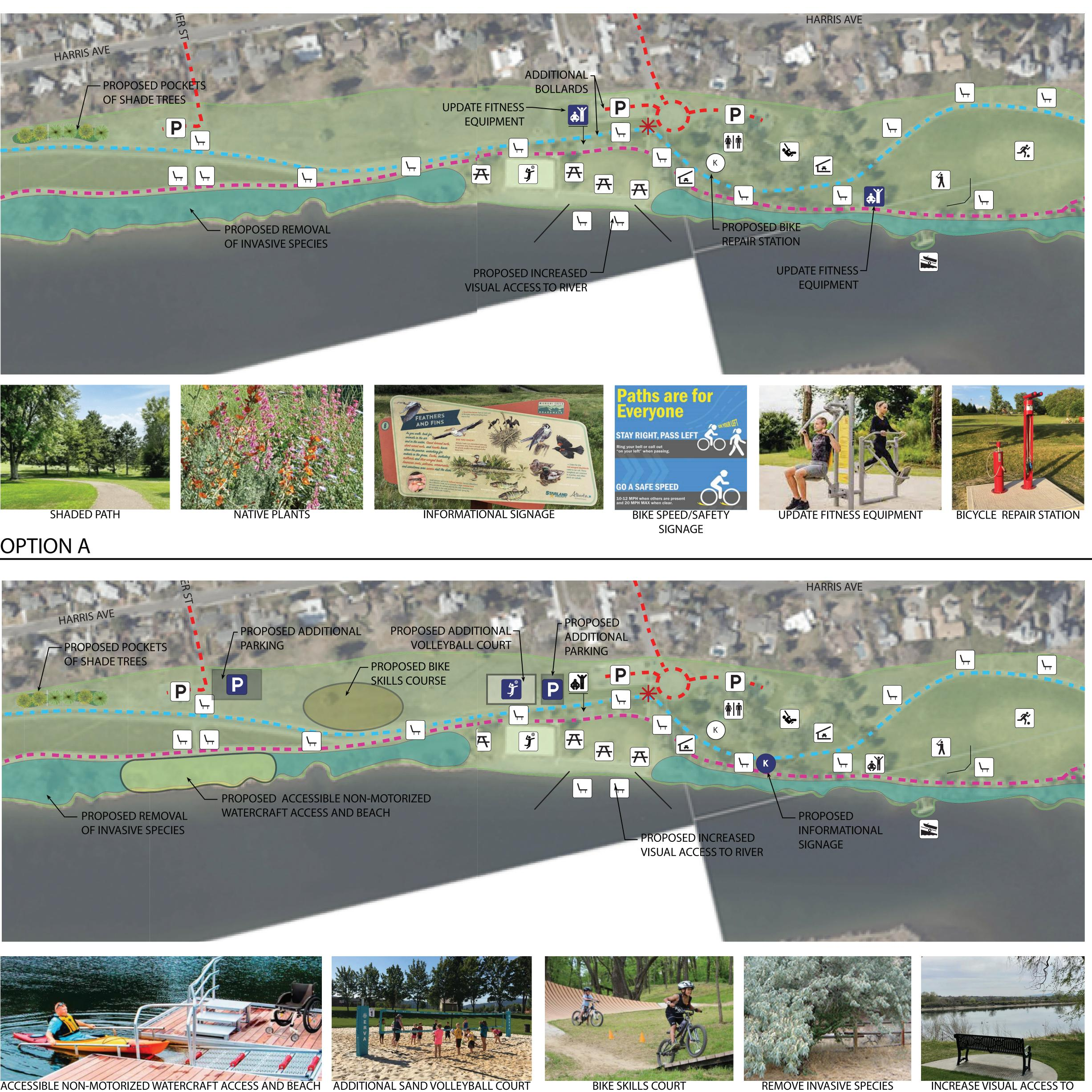


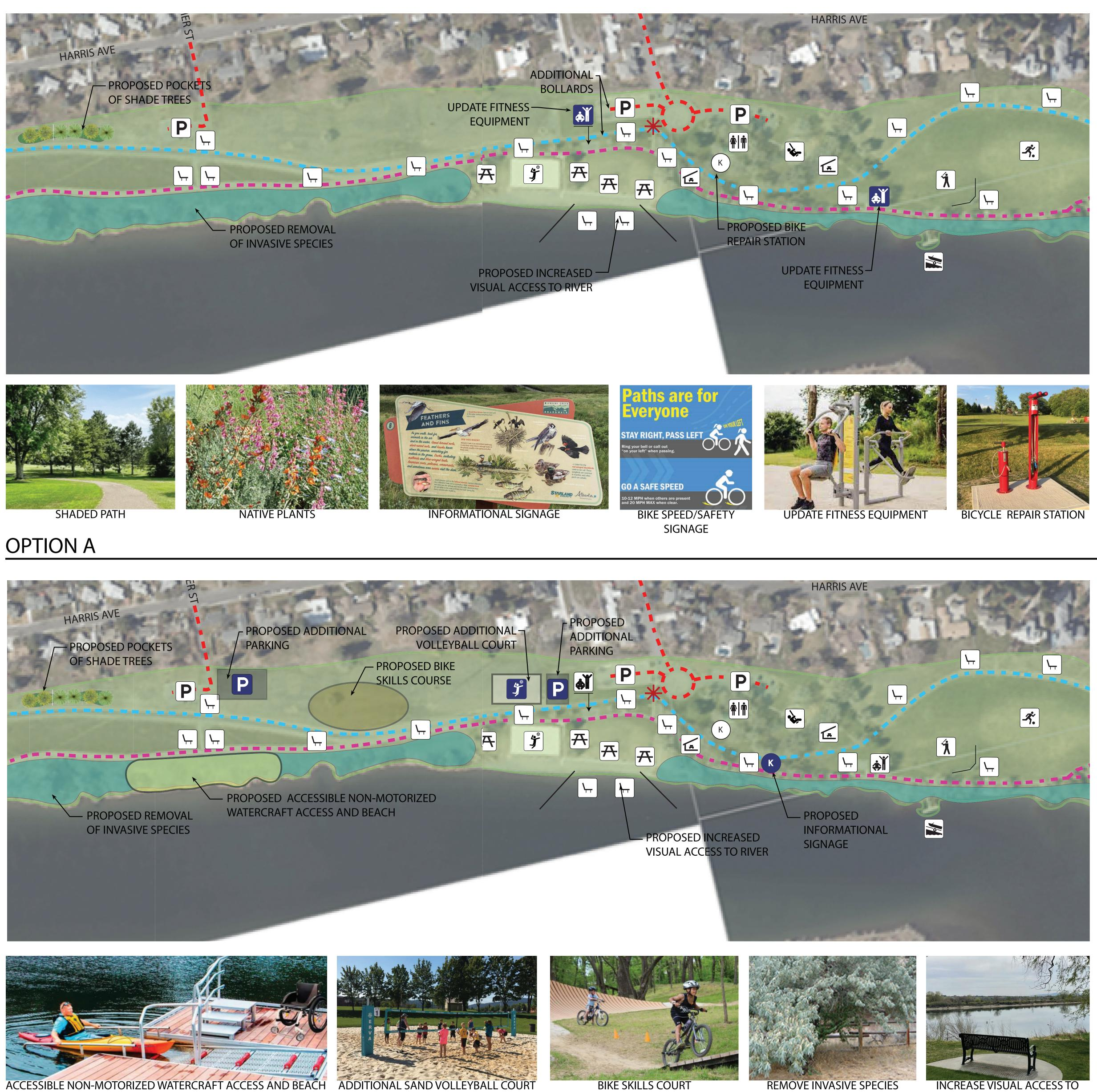












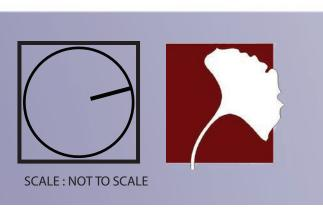
OPTION B



LESLIE GROVES PARK MASTER PLAN | PREFERRED OPTIONS | SECTION 2 RICHLAND, WA | JULY 26, 2023

RIVER IN SELECT LOCATIONS








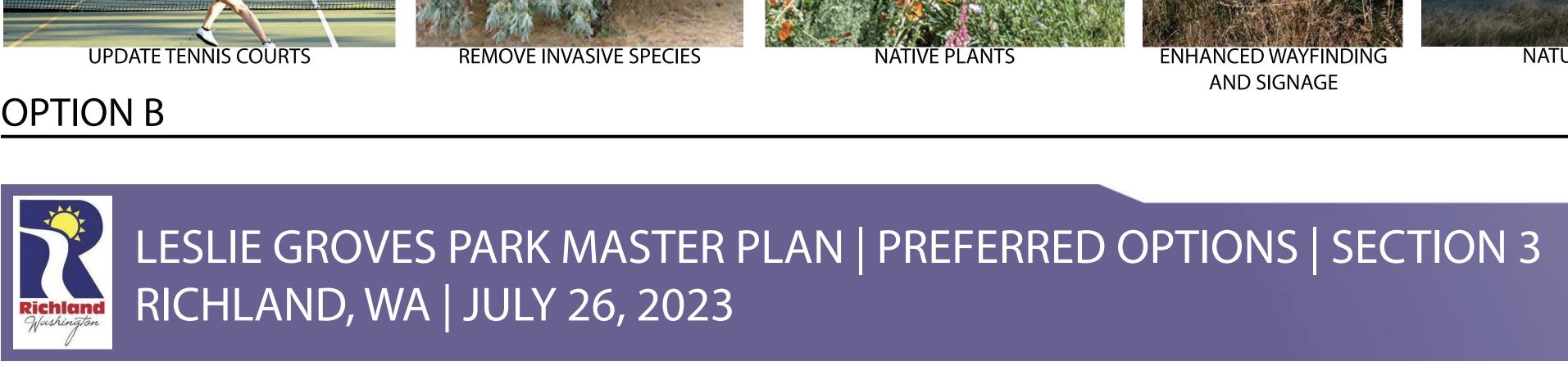
_ _ _

_ _ _

ND					
	TRAIL ACCESS	K	INFO KIOSK		EXERC
	PARK ENTRY	Ρ	PARKING LOT		BOAT
	NATIVE RESTORATION AREA		RESTROOMS	- ?` •	BASKE
-	RIVERFRONT TRAIL : PEDESTRIAN	Æ	PICNIC TABLE	Ŕ	BASEE
-	RIVERFRONT TRAIL : MULTI-USE	L æ	PICNIC SHELTER	*	TENN
-	RIVERFRONT TRAIL : BICYCLE		PLAYGROUND	- 7.	SOCC
-	VEHICULAR ACCESS			Ρ	PROPO

VOTE HERE FOR OPTION A





OPTION B



OPTION A

PROPOSED INCREASED VISUAL ACCESS TO RIVER



NATIVE PLANTS







ENHANCED WAYFINDING AND SIGNAGE





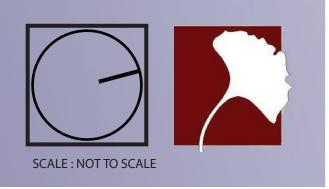
INCREASE VISUAL ACCESS TO RIVER IN SE-LECT LOCATIONS

ENHANCED WAYFINDING AND SIGNAGE

NATURE EDUCATION SPACE

NATIVE PLANT DEMONSTRATION AREA


NATIVE PLANT DEMONSTRATION AREA




VOTE HERE FOR OPTION A

VOTE HERE FOR OPTION B







K BENCH PROPOSED VOLLEYBALL COURT PROPOSED TENNIS COURT UPDATE



LESLIE GROVES PARK MASTER PLAN RICHLAND, WA



PLACE STICKY NOTE COMMENTS HERE



